# HISTORICAL CONSERVATION

IN GOULBURN:

THE CASE FOR A LOCAL

## **ENVIRONMENTAL PERCEPTION**

**VOLUME II** 

by

Louise Thrower

A thesis submitted in fulfilment of the requirements for the degree of Master of Arts

Department of History

University of Sydney

March, 1991

Goulburn Mulwaree Library

59

The University of Sydney

#### Copyright in relation to this thesis\*

Under the Copyright Act 1968 (several provisions of which are referred to below), this thesis must be used only under the normal conditions of scholarly fair dealing for the purposes of research, criticism or review. In particular no results or conclusions should be extracted from it, nor should it be copied or closely paraphrased in whole or in part without the written consent of the author. Proper written acknowledgement should be made for any assistance obtained from this thesis.

Under Section 35(2) of the Copyright Act 1968 'the author of a literary, dramatic, musical or artistic work is the owner of any copyright subsisting in the work'. By virtue of Section 32(1) copyright 'subsists in an original literary, dramatic, musical or artistic work that is unpublished' and of which the author was an Australian citizen, an Australian protected person or a person resident in Australia.

The Act, by Section 36(1) provides: 'Subject to this Act, the copyright in a literary, dramatic, musical or artistic work is infringed by a person who, not being the owner of the copyright and without the licence of the owner of the copyright, does in Australia, or authorises the doing in Australia of, any act comprised in the copyright'.

Section 31(1)(a)(i) provides that copyright includes the exclusive right to 'reproduce the work in a material form'. Thus, copyright is infringed by a person who, not being the owner of the copyright and without the licence of the owner of the copyright, reproduces or authorises the reproduction of a work, or of more than a reasonable part of the work, in a material form, unless the reproduction is a 'fair dealing' with the work 'for the purpose of research or study' as further defined in Sections 40 and 41 of the Act.

Section 51(2) provides that 'Where a manuscript, or a copy, of a thesis or other similar literary work that has not been published is kept in a library of a university or other similar institution or in an archives, the copyright in the thesis or other work is not infringed by the making of a copy of the thesis or other work by or on behalf of the officer in charge of the library or archives if the copy is supplied to a person who satisfies an authorized officer of the library or archives that he requires the copy for the purpose of research or study'.

Keith Jennings Registrar and Deputy Principal

\*'Thesis' includes 'treatise', 'dissertation' and other similar, productions.

13 hr 60 2

Alexander Harrist States of

# HISTORICAL CONSERVATION

IN GOULBURN:

THE CASE FOR A LOCAL

## **ENVIRONMENTAL PERCEPTION**

**VOLUME II** 

by

**Louise Thrower** 

SOUTHERN TABLELANDS REGIONAL LIBRARY

A thesis submitted in fulfilment of the requirements for the degree of Master of Arts

Department of History

University of Sydney

March, 1991




FIGURE 1: 'The Crumbles.' A simple brick and stone cottage built for publican, Thomas Moran, in 1860.




FIGURE 2: No. 42 Goldsmith Street. A slightly grander example of workers' housing utilising more solid local materials.




FIGURE 3: 'Beard's Cottages.' Unique stone workers' terrace built by Moses Beard circa 1850.




FIGURE 4: Smith Family office, Goldsmith Street.

Durable stone construction such as this has ensured the survival of much of Goulburn's Georgian workers' housing.




FIGURE 5: No. 81-83 Goldsmith Street. Semi-detached cottage form reflecting limited land access for workers.




FIGURE 6: No. 28-30 Australia Street. Decorative weatherboard constuction.





FIGURE 7: No. 4-6 Lithgow Street. Semi-detached Georgian cottages with random stone side walls.



FIGURE 8: No. 458-464 Auburn Street. Terraces reflecting the progression of settlement from the north to the south township.






FIGURE 9: (Above)
No. 174-184 Sloane Street.
Important elements in a
group opposite the
railway station. No. 182,
on the right of the
driveway was used as a
shop.

FIGURE 10: (Left)
No. 20-22 Clifford Street.
Former shop and workers'
housing recently
demolished.(Photo by
Garry Dutaillis and
Associates, architects,
1989.)



FIGURE 11: Cottages occupying Clifford Street circa 1880.

Like many other Georgian cottages in the street
these have since been demolished. (Photo courtesy
of Mitchell Library.)






FIGURE 12: 'Lansdowne.' This rather simple weatherboard construction belies the grander features of the interior.





'Lansdowne' stables on left with elaborately fashioned timber stall divisions, and coach house on right, both of which served Cobb and Co on the Great

FIGURE 14: (Left)
'Lansdowne' ballroom.

South Road.



FIGURE 15: 'Garroorigang' today. Decorative dormer windows were added in the 1960's whilst verandah additions were designed to combat strong south-westerly winds.




FIGURE 16: 'Garroorigang' circa 1880. (Photo courtesy of Mitchell Library.)




FIGURE 17: Former stables at 'Garroorigang.' In the late 1860's S. Harborne Belcher converted the section to the left of the gable into a schoolroom.





FIGURE 18: 'Riversdale.' The extensive verandah and controlled symmetry suggests the influence of both pattern book architecture and the Australian climate.





'IGURE 19: 'Hillside.' One of the earliest substantial town residences. Former kitchen, servants quarters, and stables located at rear.



URE 20: 'Bristowe Lodge' as it appeared in the 1880's.


The decorative use of timber represented an imaginative adaptation to the elite nature of Church Hill. The house was demolished in the 1960's. (Photo courtesy of the Mitchell Library.)





'Claremont,' No. 101
Bourke Street.
The house stands largely in its original form, however, structural evidence on the top floor indicates that French windows were installed to give easy access to the later verandah addition.

FIGURE 22: (Left)
The original selfcontained workers'
cottage on the
'Claremont' allotment.



IGURE 23: 'Saint Clair.' Major changes to the appearance have included the construction of an iron roof over the original shingle form, and a new fence.




FIGURE 24: 'Rosscrea.' One of the more imposing residences located in the West End.



IGURE 25: 'Ardgowan,' 1896. Note weatherboard section on the southern aspect and the open verandah on the northern side. (Photo coutesy of Goulburn and District Historical Society.)






FIGURE 26: 'Ardgowan' today. Several changes to the facade and the removal of the verandah destroy the house's Georgian character.



GURE 27: Manfred's major addition to 'Marston' in 1883 represented a departure from his usual tall, imposing Victorian edifices. Long, low lines were instead used to highlight the house's grandeur.



IGURE 28: A section of the original house. This structure forms only a small part of 1883 addition.




FIGURE 29: 'Hurstville' as it appeared in 1872.

A more conventional view of VictorianItalianate architecture is reflected
in its symmetrical design, however,
many of the style's decorative
details enhance the house's status.
(Photo courtesy of Goulburn and
District Historical Society.)




FIGURE 30: 'Hurstville' today. A testament to the mid

Twentieth Century penchant for aesthetic

destruction.




FIGURE 31: One of Andrea Stombuco's few residential designs in Goulburn.

'Euthella' reflects the grandeur he also devoted to religious and educational establishments.

(Sketch taken from Sydney Mail, 4<sup>th</sup> February, 1882.)






FIGURE 32: The Goulburn College of Technical and Further Education now embraces and obscures 'Euthella.'



URE 33: 'Lawrenny,' No.5 Lawrenny Avenue. The house was designed by H.H.Voss in 1878. Former kitchen and servants' quarters at rear.



GURE 34: 'Kippilaw' coach house was designed by Voss in 1859 during the earlier period of his architectural career in Goulburn.



FIGURE 35: John Street.

Areas of southern and inner western Goulburn were dominated by Victorian cottages situated close to work places.




FIGURE 36: Australia Street.




FIGURE 37: The utilitarian and decorative characteristics of the Victorian cottage demonstrate architectural variation on a smaller scale.




FIGURE 38: Horne Square cottages. The convex verandah roof was used as a uniform decorative feature in this group of Victorian cottages.



FIGURE 39: Unsympathetic verandah enclosures pose the largest threat to the conservation of Victorian cottages

And in exercitive programmed for the contract of the contract




FIGURE 40: No.97-99 Faithfull Street. Coordinated semidetached cottages add uniformity to the streetscape.




FIGURE 41: No.54-56 May Street.




FIGURE 42: No.14-20 Bradley Street. This group, built in the early 1880's by Thomas Stubbings, is highlighted by uniform street presentation.




FIGURE 43: No.12-18 Grafton Street.

The low lines and simple design of workers' cottages are highlighted by attractive street presentation.




FIGURE 44: No.87-93 Faithfull Street.




FIGURE 45: No.118-132 Bourke Street. Recent work has obscured the social value of the terraces but has accommodated Twentieth Century living needs.






FIGURE 46: Bourke Street terraces 1990. The metropolitan character of Goulburn in the 1880's was admirably reflected in this group. (Photo coutesy of Goulburn and District Historical Society.)



47: No.11-17 Bradley Street. An ordinary example of the terrace but nevertheless indicative of Goulburn's working class component during the 1880's.



: 48: No.307-313 Sloane Street. Terraces suitably located near the city centre and work places.




FIGURE 49: No.166-172 Sloane Street. These terraces opposite the railway station form a valuable part of the streetscape.




FIGURE 50: No.123-127 Clifford Street. Terraces loan a degree of uniformity to the streetscape.

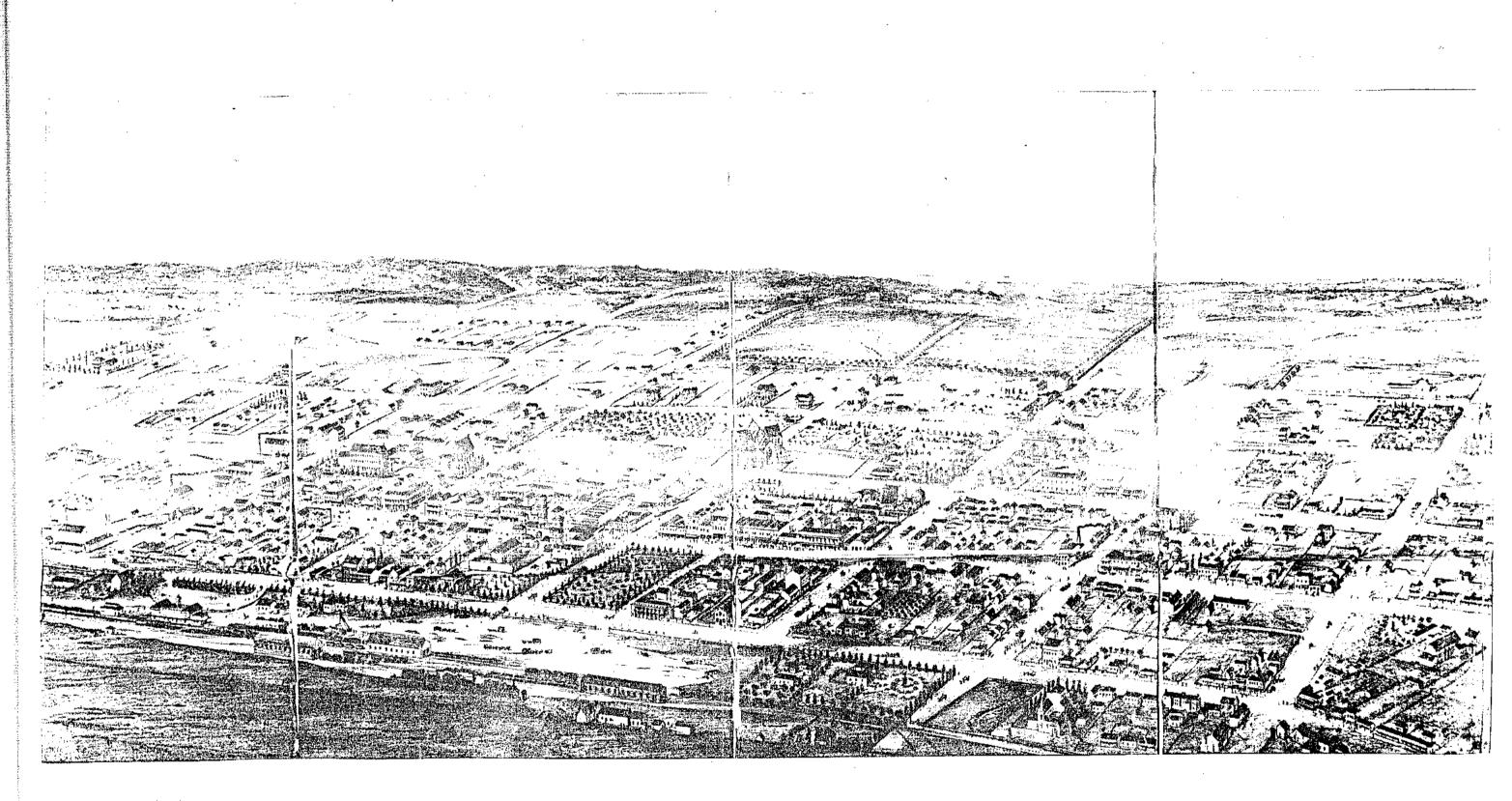


FIGURE 51: GOULBURN, 1882. SOURCE: ILLUSTRATED SYDNEY NEWS, 30<sup>th</sup> SEPTEMBER, 1882.

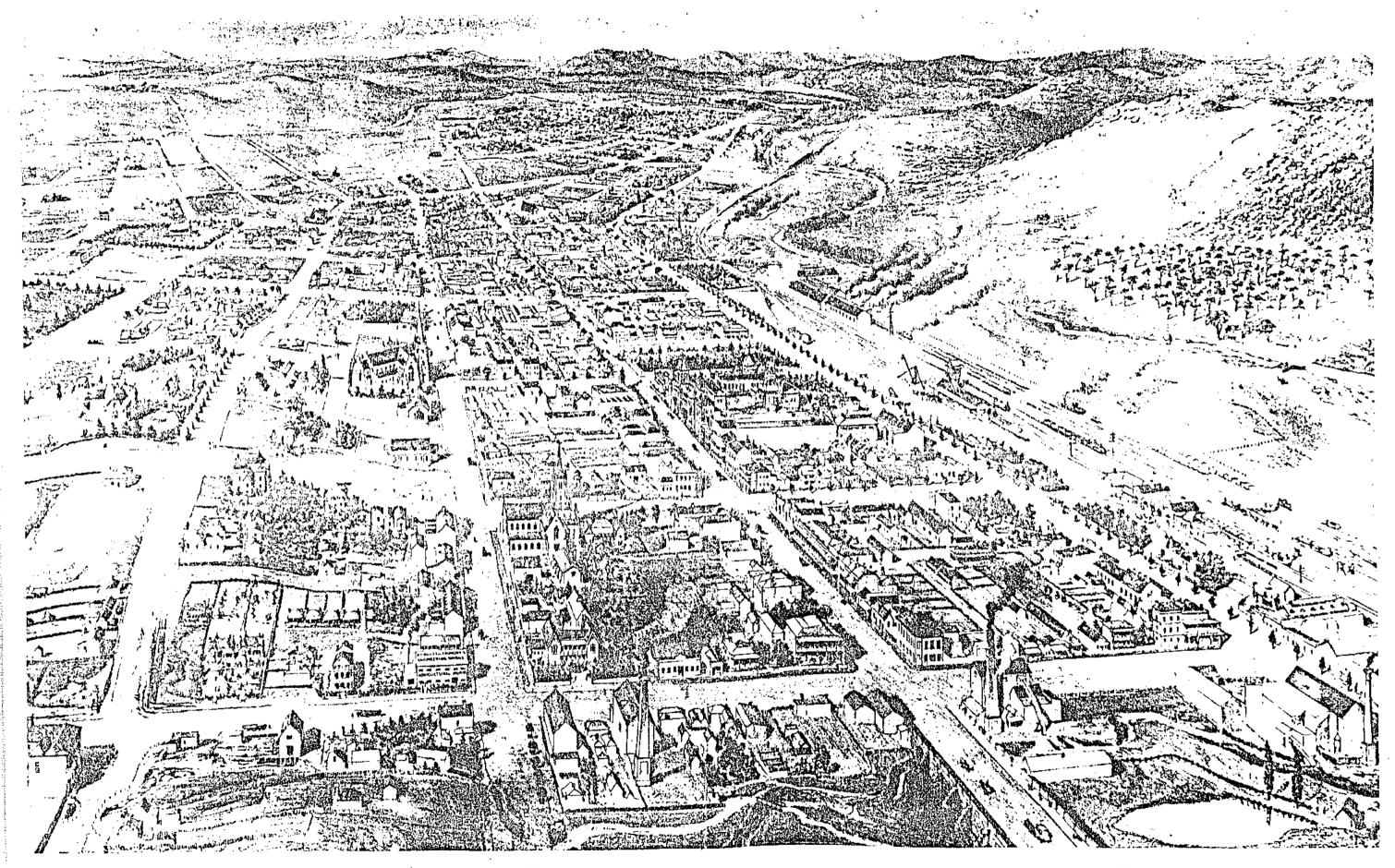


FIGURE 52: GOULBURN, 1888. SOURCE: ILLUSTRATED SYDNEY NEWS, 5<sup>th</sup> JULY, 1890.




FIGURE 53: No.16-18 Beppo Street. Unsympathetic fence design obscures many of the decorative architectural features.



FIGURE 54: No.62 Clifford Street. Designed by E.C. Manfred in 1881.




FIGURE 55: 'Marlowe,' No.38 Prince Street. Henry Kadwell's house, built in 1886, reflects the prosperity of the fruit growing industry during the 1880's. Wells were situated around the house to water a near-by orchard.




FIGURE 56: 'Teneriffe' represented a departure in style for Manfred when he designed additions in 1887. Slender, pointed arch windows loan the house a Mediterranean appearance.



Entrance Front

GURE 57: Manfred's original design of 'Ravensworth.'

(Sketch courtesy of Goulburn and District

Historical Society.)



JRE 58: Manfred continued the Gothic theme of the original house in the 1892 additions. An interesting feature of the extensions is that the triangular portions above the windows are not merely external decorative features, but are continued inside, thereby creating unusual ceiling shapes.






FIGURE 59: (Above)
Extensions to the
monastery in the 1950's
obscured a section of
the original house and
showed scant regard for
Manfred's work.

FIGURE 60: (Left)
Although the architect is unknown, it is likely that Charles Rogers influenced the design of 'The Towers' in the same way that he determined the grandeur of his retail stores.



FIGURE 61: The 'Coffee Palace' was clearly designed for a wealthier class of tenant.




FIGURE 62: J.W. Wombey's house, built in 1886, is a testament to the wealth of the retailing sector during this era.



FIGURE 63: 'Carrawarra.' John Hilly's short association with Goulburn, and in particular, his design of 'Burrungorrolong,' suggests his influence.




FIGURE 64: W.S. Foxall's house featuring Manfred's diamond trademark in the gables.




FIGURE 65: No.74 Deccan Street. Owen Furner's home stood as a landmark in the west when it was built in 1882. Like many Victorian homes, it has been converted to an apartment block.



FIGURE 66: 'Highgate,' No.16 Church Street. A suitable affirmation of John Knowlman's standing in the community.

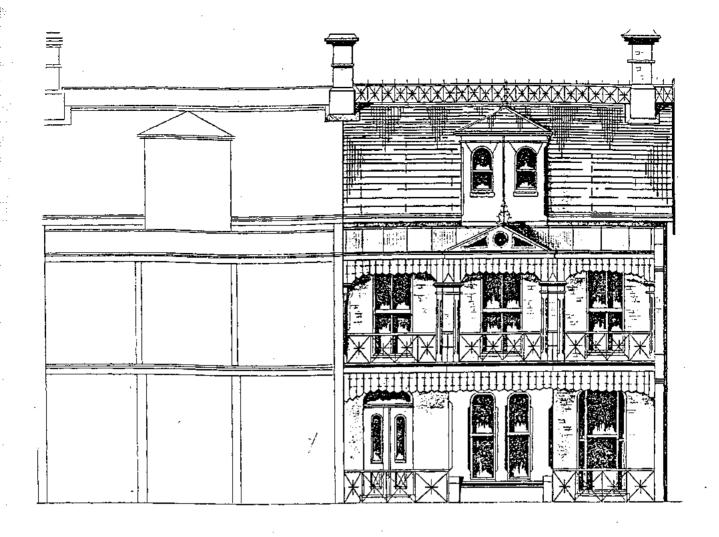


FIGURE 67: No.24 Church Street. This is just one of the designs Manfred considered for extensions to the house. (Plan courtesy of GDHS.)



FIGURE 68: Additions have caused irrepairable damage to the Church Street precinct.




FIGURE 69: No.22 Church Street. Additions which showed little respect for the original form of the house have created a rational precedent for demolition.



FIGURE 70: 'Clandulla,' No.144 Cowper Street. Recent removal of stucco revealed the neat, smooth stonework used in the house's construction.






FIGURE 71: (Above)
No.142 Cowper Street.
House built for F.R.
Armstrong in 1890.

FIGURE 72: (Left)
No.138 Cowper Street.
Relatively simple
designs were afforded
grandeur by virtue of
their location on
Church Hill.





FIGURE 73: (Left)
No.136 Cowper Street.
Decorative detailing
on the bay window
and southern elevation
suggests that verandah
additions have obscured
other significant
elements.

'Wandara,' No.130 Cowper Street. Dalglish's wealth was apparent in the grandeur of his home and in the array of outbuildings which once occupied the allotment.






FIGURE 75: 'Glenelg,' No.126 Cowper Street. Unsympathetic additions do little justice to the original form of the house.

Front Elevation

FIGURE 76: 'Heraldene'- one of Manfred's early
Victorian designs. Details such as
the gablette, decorative wooden
verandah posts and the side bay
window set the precedent for later designs.









FIGURE 77: (Above)
Goulburn Nursing Homea clear example of
incompatible usage.

FIGURE 78: (Left)
Manfred's original plan
of the eastern
elevation (top left)
and the house's facade.
(Bottom left). (Photo
of original Manfred
plan held by GDHS.)





'Rossneath' - A valuable element in the West End demonstrating a strong link between socio-economic conditions and geography.

FIGURE 80: (Left)
No.5 Beppo Street. One of
a number of homes owned
by A.M. Betts in the 1880's
Note similarities in the
design of 'Rossneath.'




FIGURE 31: No.211 Cowper Street. Whilst only the basic principles of Victorian architecture were employed in the house's design, the structure is an important element in the West End.




FIGURE 82: No.213 Faithfull Street. Early adoption of the complex roof line and the use of purple slate roof tiles are notable features of this 1885 design by Manfred.



FIGURE 83: No.215 Faithfull Street- an almost identical design to that of its neighbour.




FIGURE 84: 'Pineleigh' was built on a large area of land in 1890 for H.B. Monkley. The architect is unknown.



FIGURE 85: 'Richmond Villa,' No.
62 Clinton Streetcirca 1965. (Photo by
Leon Oberg.)



FIGURE 86: 'Richmond Villa' today. Tall garden trees and an unsympathetic side addition detract from the house's historical value.



FIGURE 87: No.4 Belmore Street- artistic use of polychrome brickwork.



FIGURE 88: 'The Potteries' in Common Street is an imaginative exhibition of polychrome brick-work. The house was built in 1890 for Francis Gulson using bricks from the family's factory. The diamond insignia in the gable and the shape of the chimney suggest Manfred's influence. Note flat terracotta roof tiles.



FIGURE 89: No.64 Montague Street. Like many details on the Federation house, slate roof tiles were used in a decorative mode.




FIGURE 90: No.6 Hurst Street was built for Russell Conolly in 1890. Parlour at front right, central portico, and sitting room at left. Gables and bay windows are repeated on the eastern and western elevations.



URE 91: 'Shanklin,' 24 Hurst Street. Constructed in 1911, the house is a later and more simplistic example of Queen Anne architecture.



FIGURE 92: No.21 Hurst Street. Extensive use of French windows, the spacious quality of the verandah, and decorative tiling contribute significantly to the predominantly Federation character of Hurst Street. Note bull-nose cuttering.




E 93: No.2 Belmore Street. Complex roof form taking advantage of the corner block. Unsympathetic roof addition.



RE 94: 'Illilliwa,' No.12 Belmore Street. R.H.

Clifford purchased a portion of the 'Hurstville' subdivision in the early 1890's on
which to construct the house.



IGURE 95: Federation style weatherboard houses in Lorne Street.



'IGURE 96: No.276 Bourke Street mixed elements of the Victorian and Federation house when it was built in 1892.



FIGURE 97: (Left)
No.14 Church Street. The picturesque qualities of the Queen Anne style are offset by a land-scaped curtilage.

FIGURE 98: (Below)
No.44 Montague Street.
In contrast to the
Victorian house, the
qualities of Federation
architecture were such
that a corner block
gave free reign to the
architect's imagination.





FIGURE 99: 'Tarcoola'- a split level arrangement taking maximum advantage of landslope and providing a picturesque view.




FIGURE 100: No.45 Eldon Street was built by Leonard Holloway in 1906. Former kitchen, pantry, and pump house are situated at the rear.



IGURE 101: Decorative aspects of the Federation house were minimised in the duplex, however the form appealed to low income earners.





FIGURE 102: Clinton Street. Edwardian group highlighted by the crescent shape in which they were built.



FIGURE 103: No.84 Clifford Street. Built in 1919, the house represents a late adoption of the Queen Anne style. The stables and coach house which once occupied the rear have been demolished.



IGURE 104: Former Mechanics Institute. The original part of the building was built in 1859. It forms an integral part of the precinct not only for its aesthetic value, but also for its social and educational significance in Goulburn's history.






FIGURE 105: (Above)
The Goulburn Club,
constructed in the mid
1840's, bordered the
central market place.

FIGURE 106: (Left)
Entrance to the Bull
and Woodward auction
yards which once
occupied the rear.
Constructed 1847.




FIGURE 107: (Left)
Auburn Street.
The absence of
conservation controls
admitted challenges to
dominant and picturesque
elements in the main
street.

PIGURE 108: (Below)
Unimaginative bank
buildings punctuate
blocks in the main
street, frequently
detracting from the
Victorian character.









FIGURE 109: (Above)
No.51 Grafton Street.
Built circa 1850.
Former inn and
saddler's shop.
Structural evidence
suggests the existence
of an upper verandah.

FIGURE 110: (Left)
No.67 Grafton Street.
Former Builders Arms
Hotel built in 1857.
Large barn at rear.



GURE 111: Georgian shops and inns which originally catered for traffic on the Great South Road are most apparent in this 1884 photograph of Grafton Street. (Photo courtesy of GDHS.)




FIGURE 112: Grafton Street today.



FIGURE 113: Craig Street. Former Presbyterian Manse(left) and church.

The church has since been demolished. (Photo extracted from <a href="Sydney Mail">Sydney Mail</a>, 15<sup>th</sup> April, 1876, and reproduced by the State Library of New South Wales.)




FIGURE 114: Overt advertising and the demolition of the schoolhouse which adjoined the manse detract from the building's significance.




FIGURE 115: Corner of Sloane Street and Blackshaw Road.

William Conolly moved his flour mill to this site in 1908. The former swimming baths in the foregound were built in 1892. The entire complex demonstrates sympathetic utilisation for commercial purposes.



FIGURE 116: Old Goulburn Brewery. The former flour mill at left now houses a bar, restaurant, and art gallery. Maltings and brewery at right.




FIGURE 117: The Southern Star Hotel, 1985.

The hotel was built in the late

1850's. (Photo courtesy of GDHS.)



FIGURE 118: The Southern Star Inn is now used as a restaurant.



FIGURE 119: Former workers' cottages, typical of many which once occupied this area, were reconstructed for tourism purposes at the Southern Star complex.



FIGURE 120: Historical reconstruction designed to complement surroundings.




FIGURE 121: The former Coach and Horses Inn, Grafton Street, 1985. (Photo courtesy of GDHS.)


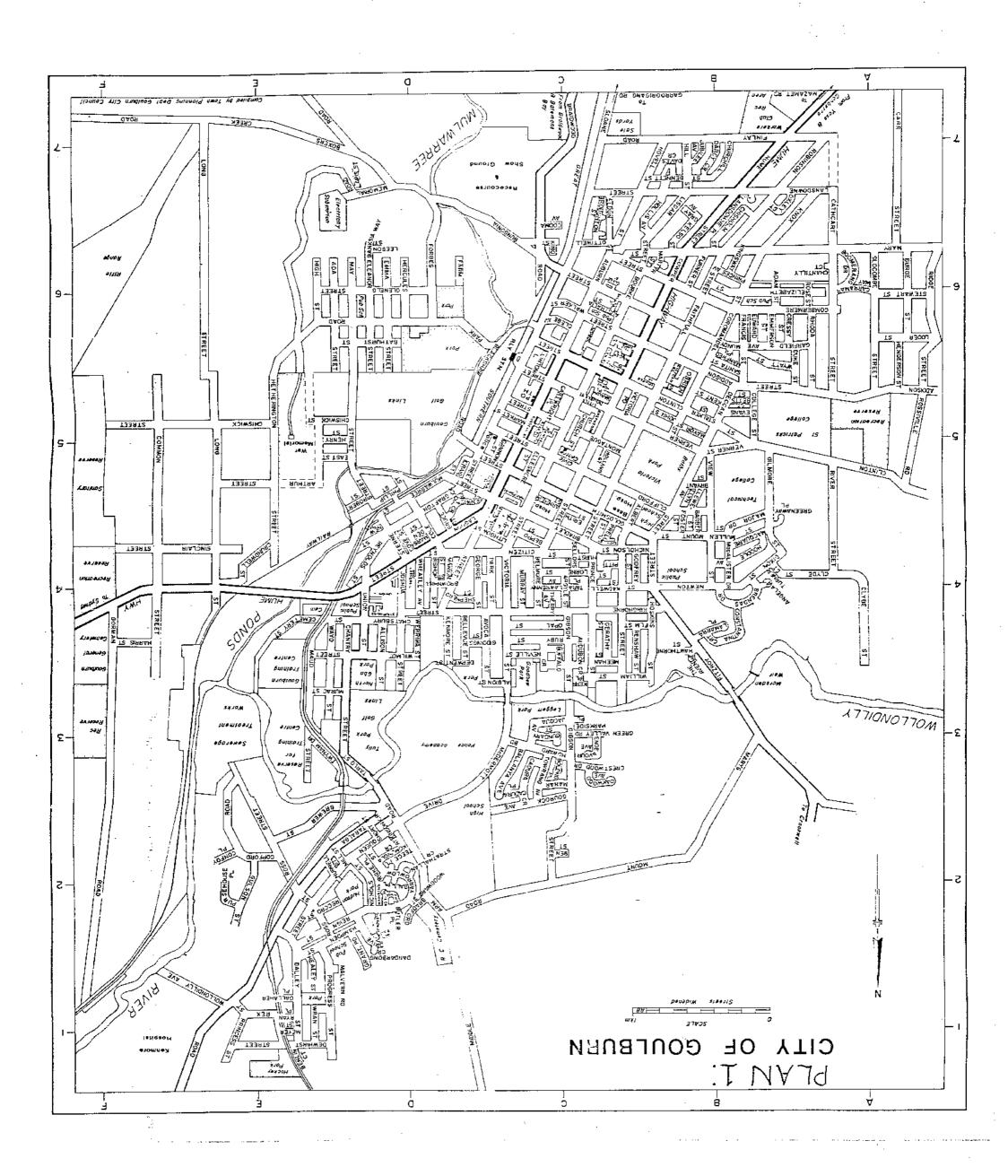


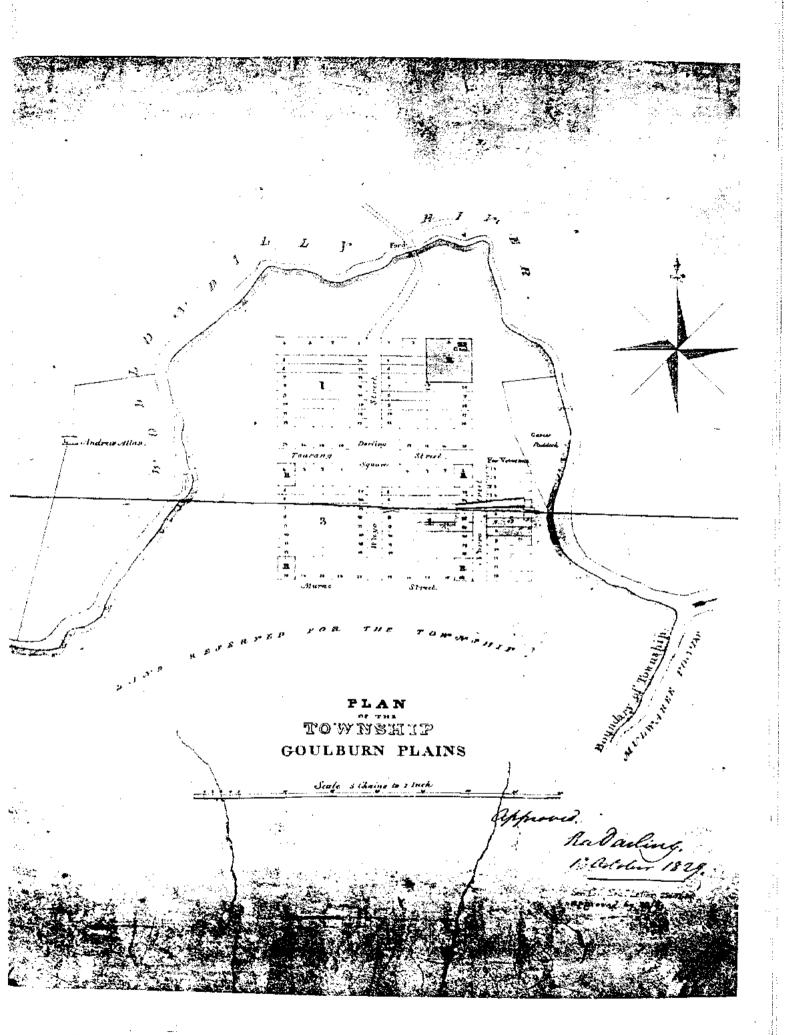
FIGURE 122: The building as it stands today. Conservation work involved the construction of dormer windows and a verandah which were original features.

SOUTHERN ZARIKANDS



## INDEX TO GOULBURN STREETS

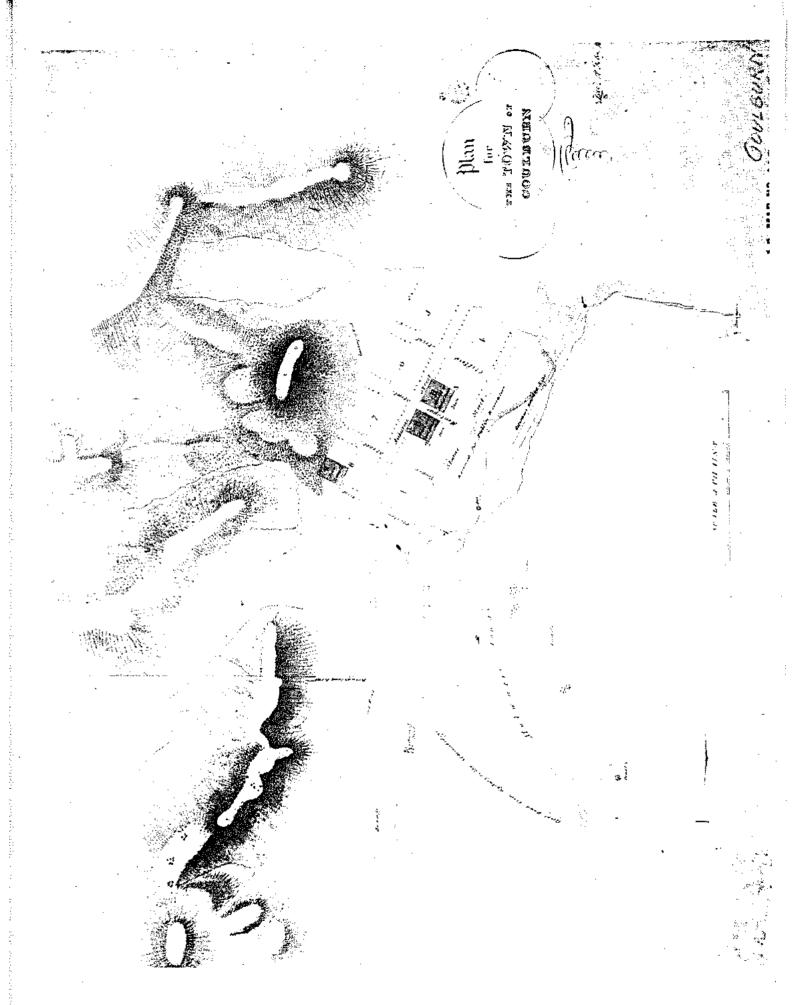
LOCALITIES									
			D			j			1.
Bradio dville	D2							Phillip St	DS
Eastgrove	DG.		Dalley St.	Ė١		Jacqua Av	C3	Piit St	84
Garfield	85		Dandarbong Cr	<b>D</b> 1		John St	<b>B</b> 5	Prett St	C5
flield	C4		Darcy Gr.	B7		Joshua Sr	° D4	Prince St	Ç4
			Davins Cr.	87		Jubilee Av	87	Princess St	E 1
Α			Deccan St	B5			_	Princes Av	A6
Ada St	D6		Denison St	C5		ĸ		Progress St	D1
Adam St	86		Derwent St	Č4			_	rrogress ar	D1
Addison L.			Downist St.	Εí		Kadwell St	8₁		
	C6		Dixon St	B4		Kelon St	B6	Q	
Addison St	A5.85					Kenmore St	D4	Queen St	D2
Albert St	C4		Duck Av	05		Kent St	85		
Albion \$1	СЗ		Doke \$1.	A5		Kerr Pl	C3	FI	
Allison SI.	Ð4					King St	Č6	11	
Argyle St.	C4		E			Kinghorne St.	C4	Record St	D2
Amheim St	C4		East St	D5				Reign St	0.2
Atkinson Cr.	D2					Kingsway	86	Renshaw St	В.3
Anhum St	C6		Edward St.	D6		Kirke Pt	D2	Rex St	£١
	C4		Eldon St.	C6		Knox St	AG	Reynolds St	D4
Audubon Cr			Eleanor \$t.	D6		Komungla Cr.	D2		AG
Australia SI	C6		Elizabeth St	B6				Blioda St	
Avoca \$1	C4		Ellesmere St	C5		ι		Ridge St	AΘ
			Ehn St	B4				River St.	A5
n		·	Emma SI	D6		Lansdowne PI	<b>B</b> 7	Robert St	IJ5
Ball Pt	0.0		Emmerson St	B6		Landsowne St	<b>B</b> 7	Robinson St	A7
	D5		Enth St	G4		L∧goon Si	D4	Rose \$1	Ðú
Ba⊪anya Av	C3					Lapis St	07	Ross PI	C\$
Ballina St	C6		Evans St	B5		Lawrenny Av	C4	Boss St	62
Barber St	84		_			Lilac PI	C5	Bossiville Bd	A5
Batturst St	06		ŗ			Lisgar St.	87		
Bellevoe St	D4		Faithful St	86		Lithuow St	C4	Ruby St	C 4
Betmare St	C4		Faun Ad	06				Russell St.	C5
Ben St	Č2					Little Addison St	C6	Byan Pl.	E.I
Brobullen Pl			Feriwick Cr.	C5		Little Boucke St	C5		
	02		Fiolog <b>R</b> d	87		Hewellyn Av	85	\$	
Bennett St	87		Fitzrby St	B3		Loder St	A6	0-0-10	43.0
Верро \$1	C4		Forbes St	60		Long St.	€5	Sallard St	85
Betts St	85		Foster St	D4		Larna \$1	C4	Santa St	85
Bishop <b>S</b> t	D4		Francis St	86				Sellors St	C4
Blackshaw Ad	C6		Fucher SI	86		м		Shepherd St	C-1
Bolong PI	C3			<b>D</b>				Shepherds Ct	C5
Boomerang Or	A6		G			MacAlister Dr	84	Short St	0.2
Bourke St	Ç6					Macquarie St	B4	Show St	B-I
Borres Creek Ha			Gallaher Pl.	Εı		Major Dr.	B5	Sur tau St	€₁
			Gannon St	C5		Malvien Rd	ĐÌ		
Bradford Dr	02		Garfield Av.	86		Manar St	C3	Sloane St	C5 G7
Bradiey \$1	C5		Garroongang Rd.	B7		Manbed Pl	86	Slocombe St	AG
Braidwood fld	C7						04	Stalker St	835
Broughten St	C7		George St.	C4		Marrion St		Sterm St	C)-4
Brownfull St	D4		Gerathy St	C4		Market SI	C5	Stewart St	Δδ
Bridge St	D4		Gibson St	C4		Marsden St	04	Steathaird L	D4
Bryant St	85		Giddings \$1	C3		Martyr St	86	Similarilari Cr	02
			Gilmore St	A5		Mary St	A6.86	[	07
Bullato Cr.	C.1					Marys Mount Rd	B2	1	
Bungania Ad	Đ7		Glebe Av	C6		Mand St	E3 -	Tara PI	C4
Burge St	A6		Glebe SI	Ç6				Faraiga Aig	ĒΖ
Buller Pl	D2		Glendare Cr	Ð2		May St	D6	Tado St	D3
			Gleneig St	Ω6		Mayor St.	85	Taylor St	03
С			Godfrey St.	B-1		Mazamet Ad.	A7		
			Goldsmith St	C4		McDermoil Dr.	C3	Teece PI	03
Catoura Cr	C3		Gorman Rd	FЭ		McKell Pl.	C5	The Avenue	B3
Саоша Р4	C3		Gourack Av	C2				Therry Av	C4
Саналык Жау	A6		Grafton St	D5		Meehan St.	C4	Thome Av.	C5
Cartwright Pf	C5				1.	Meyer St.	E١	Towrang Av	C3
Cathoart St	A6		Grant Pd	D2	Ÿ	Memorial Rd.	D7	Turner St	A4
Cemetery St	E4		Gray Av	B6		Middle Arm Rd	D2	Lwynam Dr	υ3
Chantilly Court	A6		Greenaway PI	Λ5		MillSt	D2	U	.,,,
Chantry St.	04		Grimsell Cr	D2		Montague St	C5	_	
Chatsbury St	D4		Gundary \$1	Ç3			B4	Union C	D4
Chataolin St	86					Moud SI Mullen St		Union St	D4
			H				. B4	Usshers L	04
Chiswick St	D5,E5		Hampden St.	no.		Midwaree St	Ď5	٧	7.
Church St	C5			Đ2 C5		Mundy St	B6		
Churchill St	₿7		Hampshire L.	C5		Mura¢ St.	D3	Verner St	C5
Citizen St	C4		Harris St.	F4		Murray St	C4	Victoria Av	C5
City View Rd	C6		Hawkins Pl.	D2				Victoria Pde	C5
Clifford St	85		Hawthorne St	₿4		N ·		Victoria St	C4
Clinton L.	C6		Healey St.	E 1	•		~ .	View St	B5
Clinton Si	A5 B5,		Henderson St.	A5		Neville St	C4	11011 31	63
Clyde St			Heinry St.	Ð5		New St	D4	144	
	A4		Hercutes St	D6		Newton St	B4	W	
College St	B5					Nichols St	02	Walker St	C6
Cole St.	D4		Hetherington St.	E5		Nicholson St.	B4	Wayo St	E4
Comberniere St.	A6.B6		High St.	€6		North St.	Ç5	Werriws St	04
Common St	₽5		Hill St.	B7					
Сооліа Ау	C6		Hillview Rd.			0		Wheatley Av	D4
Coplord Rd	E2		Hoddle Av.	C5 B4		· ·		William St	C3
Coromandel St	96		Hollis Av.	B7		Opal St	C4	Wilmot St	D4
Cove St	D4		Horne Sq.	C5		Offiwell St.	C6	Wallandilly Av	€1
	85		Hoskins St.	B4		Oxley St.	B7	Woodward St.	02
Cowper Av						,		Wran St.	Č1
Cowper St	B6.C5		Hovell St	B7		Р			
Craig St.	D5		Howard Bvd	C3				Wyati St.	B5
Cressy St	B6		Home Hwy	B7		Park Rd.	90	Y	
Crondwell St	E4		Harrell St.	D2		Park St	C4	•	
			Hurst St	C4				Yarrowlow SI	D2



PLAN 2: Plan of the township, Goulburn Plains, 1829.

Source: State Archives Authority of New South Wales.

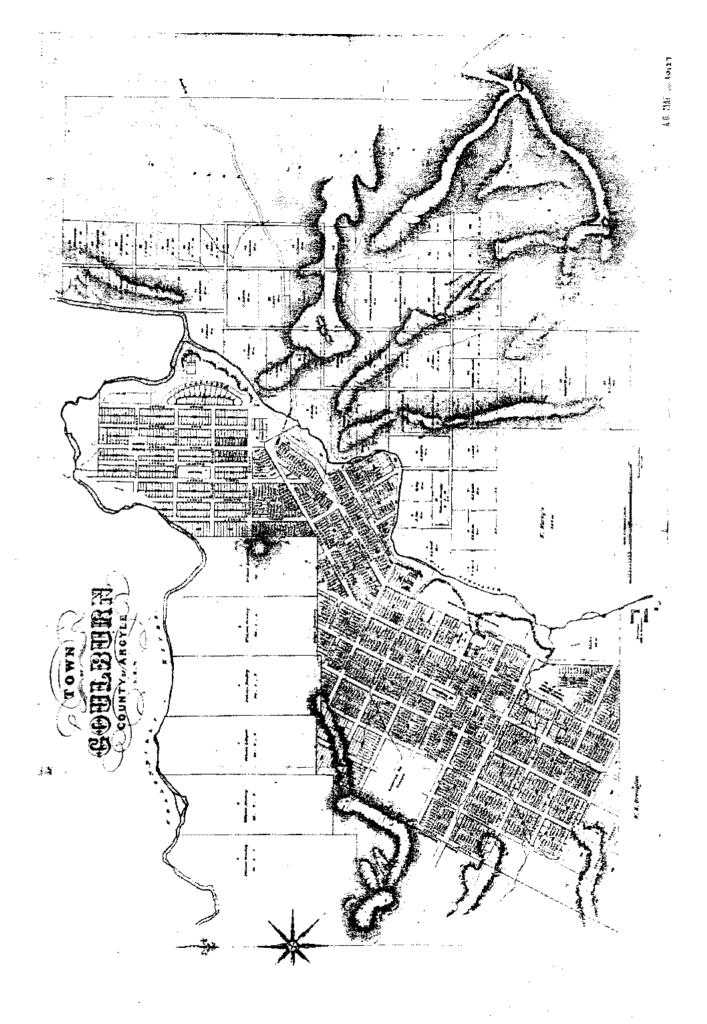
AO MAP 121.



PLAN 3: Plan for the town of Goulburn, 1833.

Source: State Archives Authority of New South Wales.

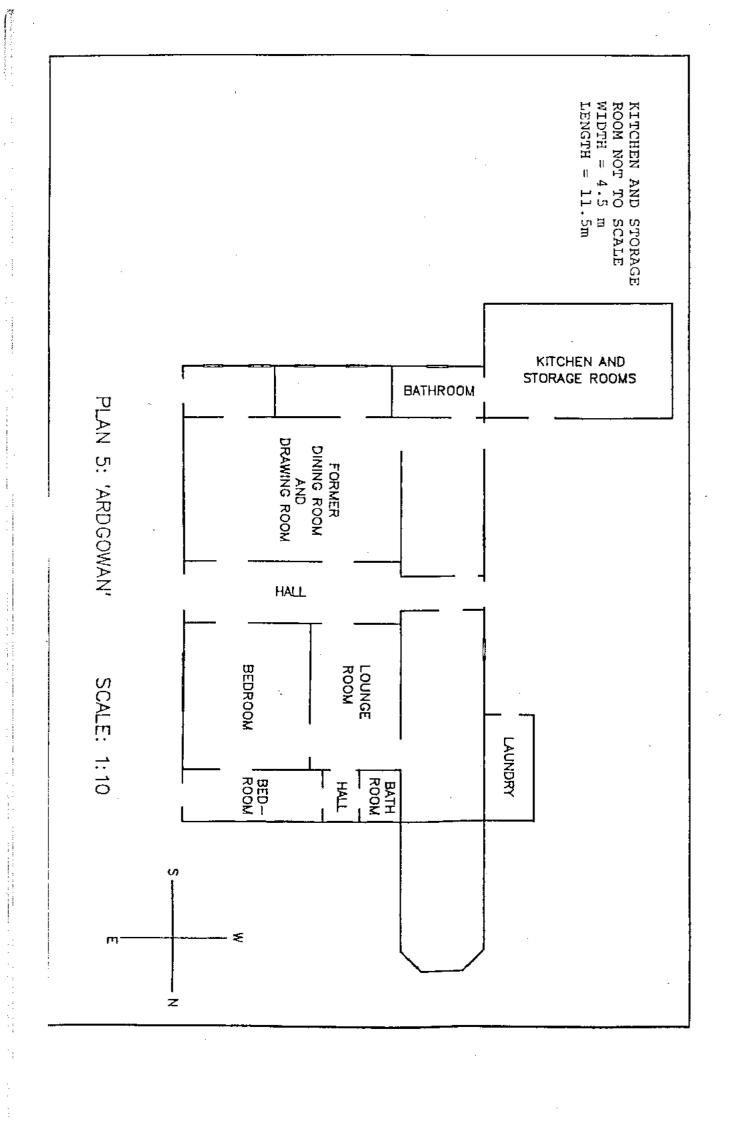
AO MAP 119.

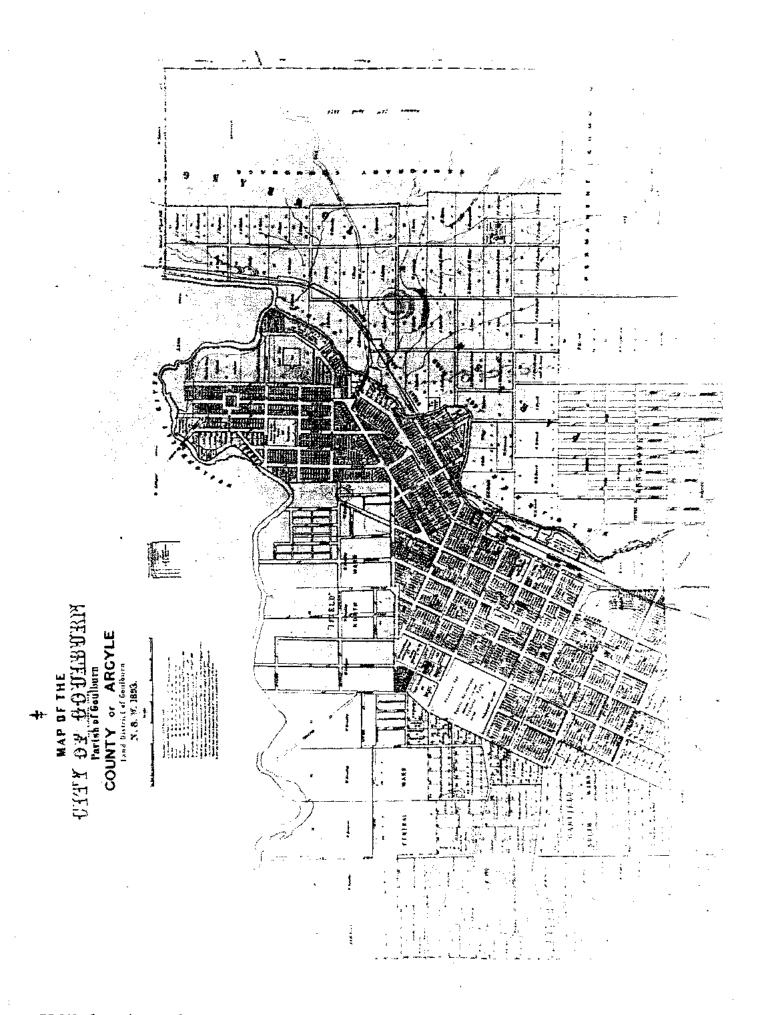


PLAN 4: Town of Goulburn, 1859.

Source: State Archives Authority of New South Wales.

AO MAP 10127.

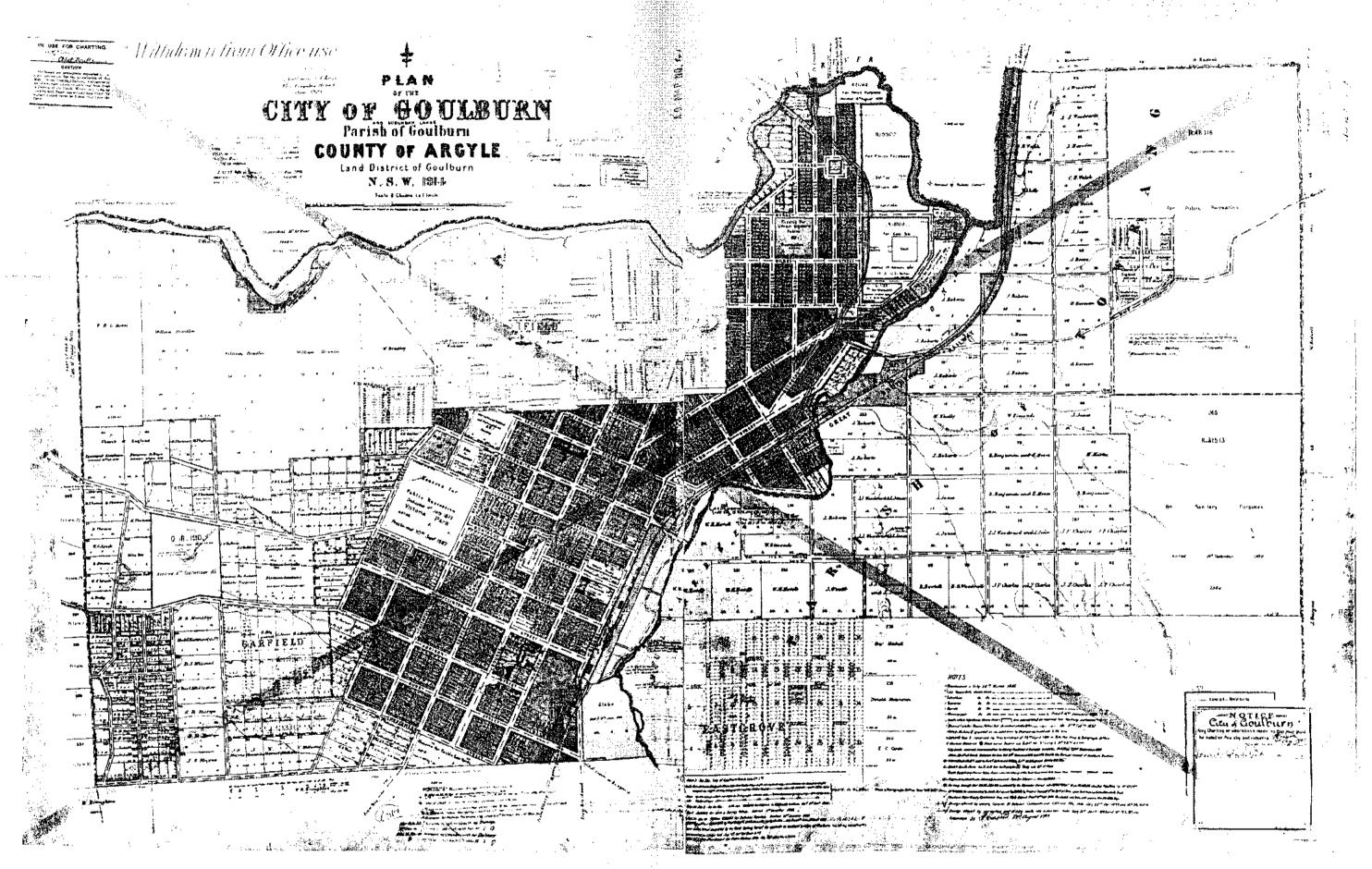




PLAN 6: City of Goulburn, 1893.

Source: State Archives Authority of New South Wales.

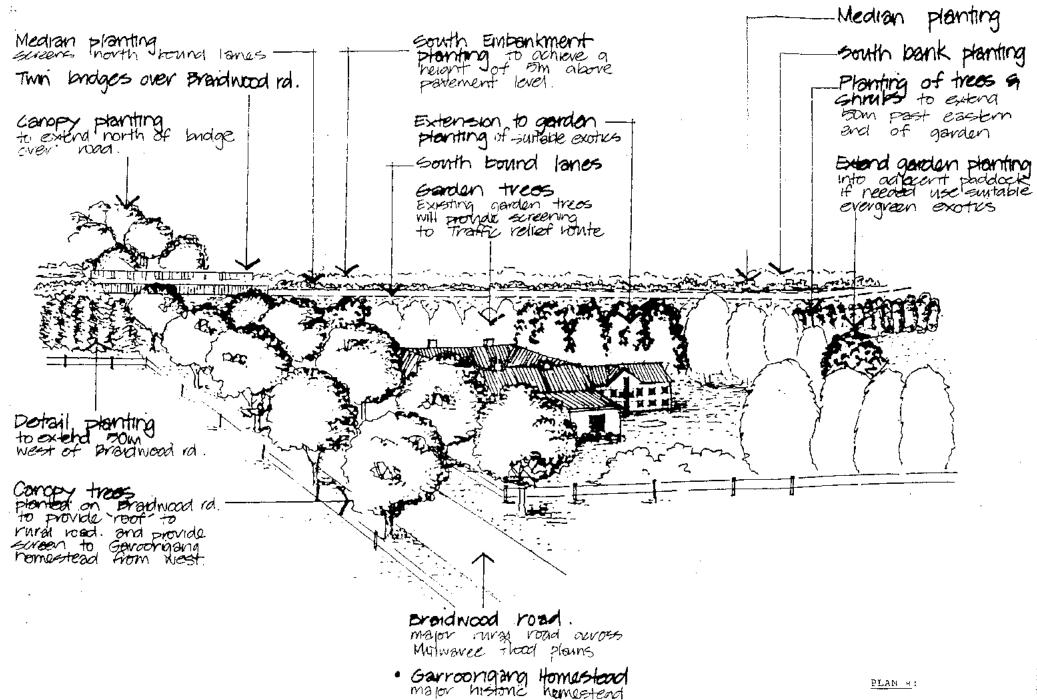
AO MAP 32566.



PLAN 7: GOULBURN, 1914. SOURCE: STATE ARCHIVES AUTHORITY OF NEW SOUTH WALES.

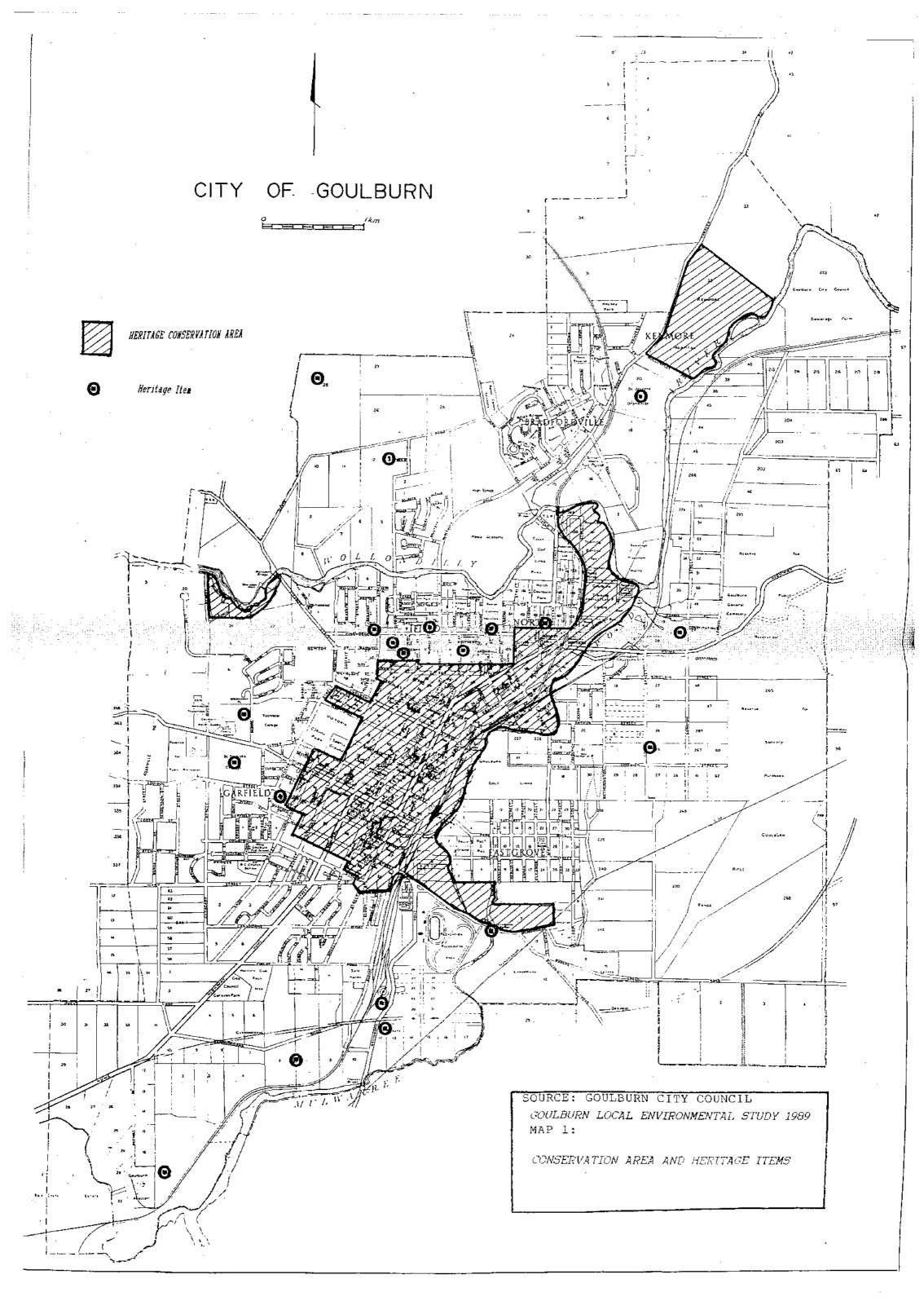
AO MAP 943,944.

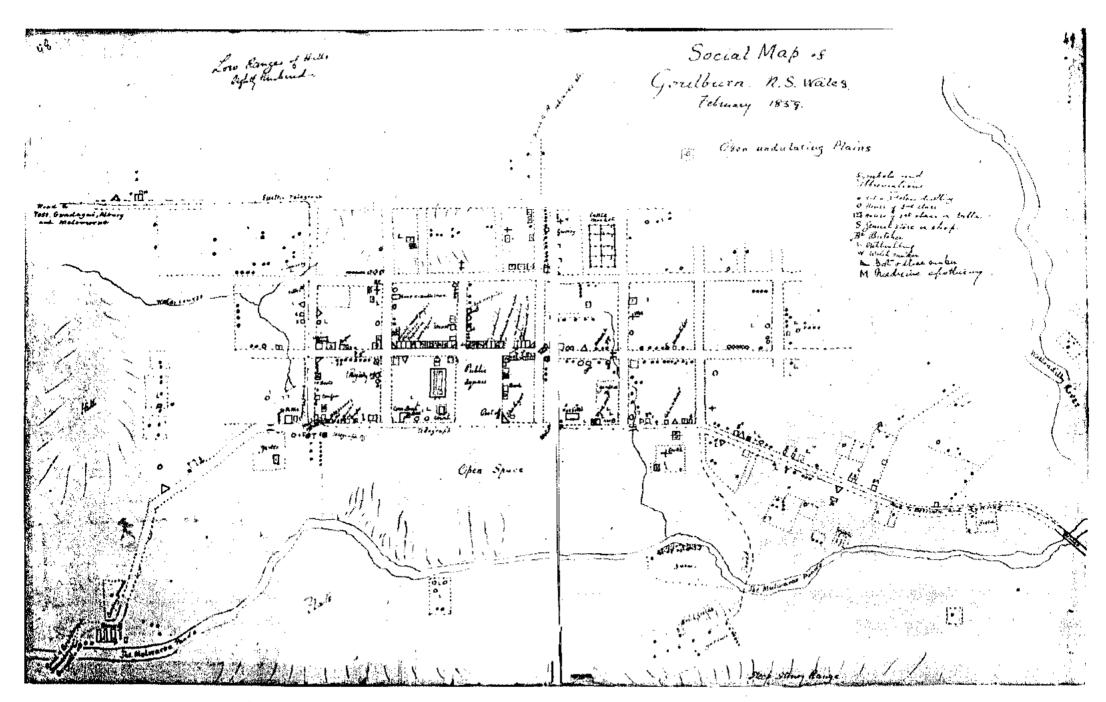




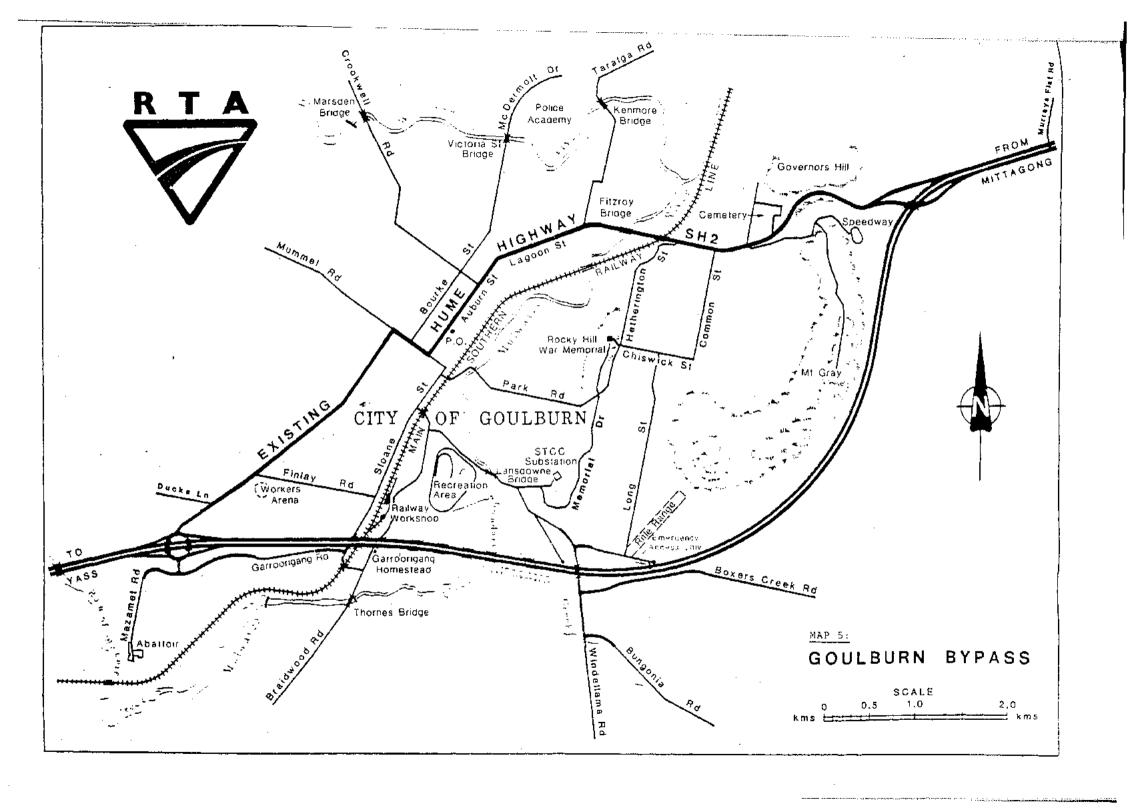
Source: FORSITE CONSULTANTS

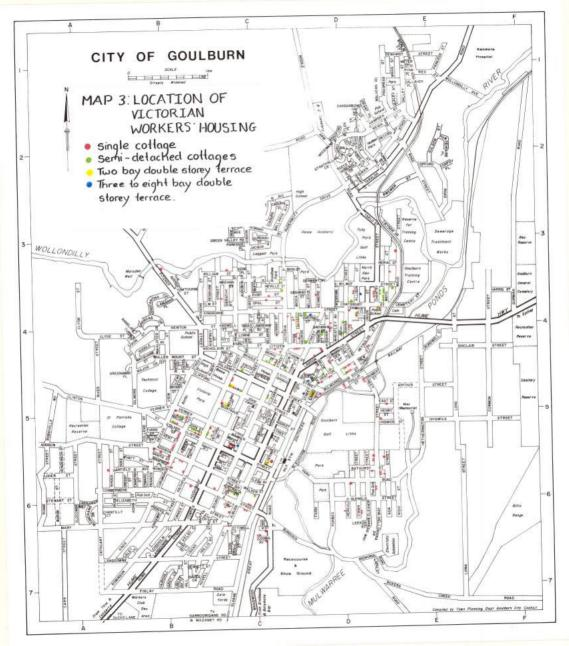
VISUAL TREATMENT GARROORIGANG





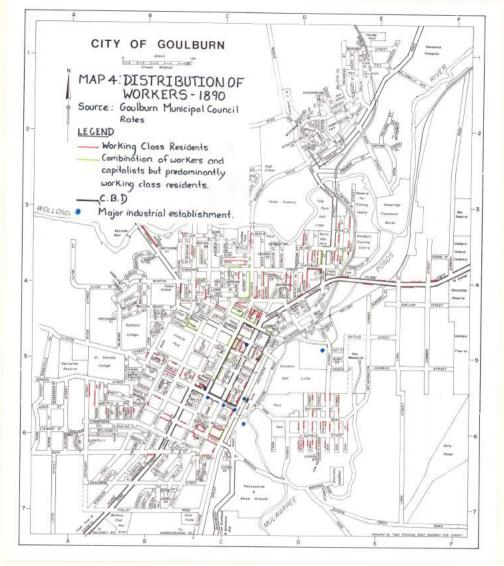
MAP 2: Jevon's social map of Goulburn, 1859. Source: Mitchell Library.





## INDEX TO GOULBURN STREETS

LOCALITIES Bradfordville Eastgrove Garfield Ifield	D2 D6 B5 C4	Cowper St Craig St Cressy St Crestwood Dr Crundwell St	B6,C5 D5 B6 C3 E4	Howard Byde Hume Hwy Hurrell St Hurst St	C3 B7 D2 C4		P Park Rd Park St Parkside Pl Phillip St Pitt St Prell St	D6 C4 C3 D5 B4 C5
A Ada St Adam St Addison L Addison St	D6 86 C6 A5,85	D Dalley St Dandarbong Cr Darcy Cr Davies Cr	E1 D1 B7 B7	Jacqus Av John St Joshus St Jubilee Av	95 D4 B7		Prince St Princess St Princes Av Progress St Pursehouse PI	C5 C4 E1 A6 D1 E2
Albert St Albion St Allison St Angels Pl Arqvie St	C4 C3 D4 B4 C4	Deccan St Denison St Derwent St Dewhirst St Dixon St	B5 C5 C4 E1 B4 D5	Kadwell St Kelso St Kenmore St Kent St Kerr PI	B4 B6 D4 B5 C3		Q Queen St R	D2
Arnheim St Atkinson Cr Auburn St Audubon Cr Australia St	C4 D2 C6 C4 C6	Duck Av Duke St E East St Edward St	A5 D5 B6	King St Kinghorne St Kingsway Kirke Pl Knox St	C6 C4 B6 D2 A6		Record St Reign St Renshaw St Rex St Reynolds St	D2 D2 B3 E1 D4
Avoca St B Ball Pl Ballanya Av	C4 D2 C3	Eiden St Eleanor St Elizabeth St Eliesmere St Elm St	C6 D6 B6 C5 B4	Komungia Cr L Lamarra Pl Lansdowne Pl	D2 B4 B7		Rhoda St Ridge St River St Robert St Robinson St	A6 A5 D5 A7
Ballina St Banksia Way Barber St Barlow Pl Bathurst St Bellevue St Belmore St	C6 D6 B4 C5 D6 D4 C4 C2	Emma St Emmerson St Endeavour Ave Erith St Evans St	D6 B6 C3 C4 B5	Lansdowne St Lagoon St Lapis St Lawrenny Av Leeson St Lilac Pi	B7 D4 D7 C4 D6 C5 B7		Rose St Ross PI Ross St Rossiville Rd Ruby St Russell St Ryan PI	B6 C5 E2 A5 C4 C5 E1
Ben St Benbullen PI Benlin Ct Bennett St Beppo St Betts St Bishop St Blackshaw Rd	C2 D2 E1 B7 C4 B5 D4 C6 C3	Faithful St Farm Rd Fenwick Cr Finlay Rd Fitzroy St Forbes St Foster St	B6 D6 C5 B7 B3 D6 B4 B6	 Lisgar St Lithgow St Little Addison St Little Bourke St Llewellyn Av Loder St Long St Lorne St	C4 C6 C5 B5 A6 E5 C4		S Salford St Sanita St Sallors St Shepherd St Shepherds Ct Short St Show St	B5 B5 C4 C4 C5 D2
Bolong PI Boomerang Dr Bourke St Boxers Creek Rd Bradford Dr Bradley St Braidwood Rd Brendas Dr Brewer St	A6 C6 E7 D2 C5 C7 84 E3	Francis St Furner St G Gallaher Pl Gannon St Garfield Av Garroorigang Ro George St Gerathy St	B6 E1 C5 B6	M MacAlister Dr Macquarie St Major Dr Malvern Rd Manar St Manfred Pl Manion St Market St	84 84 85 D1 C3 86 D4 C5		Show St Sinclair St Slocane St Slocanbe St Stalker St Sterne St Stewart St Strathaird L Strathaird L	B4 E4 C5,C7 A6 B5 D4 A6 D4 D2
Broughton St Brownhill St Bruce St Bryant St Buffalo Cr Bungonia Rd Burge St Butler Pl	C7 D4 D4 B5 C4 D7 A6 D2	Gibson St. Giddings St. Gilflore St. Glebe Av. Glebe St. Glendare Cr. Glenelg St. Godfrey St.	C4 C3 A5 C6 C6 D2 D6 B4 C4	Marsden St Martyr St Mary St Marys Moont Rd Maud St May St Mayor St Mazamet Rd	D4 B6 A6,B6 B2 E3 D6 B5 C7 C3		T Tara PI Taralga Rd Tarlo St Taylor St Teece PI The Avenue Theny Av	C4 E2 D3 C4 D2 B3 C4
C Caoura Cr Caoura Pl Carr St Carramar Way	C3 C3 A7 A6	Goldsmith St Gorman Rd Gourock Av Grafton St Grant Pde	F3 C2 D5 D2 B6	McDermott Dr McKell Pl Meehan St Melliodora Dr Meyer St	C5 C4 D6 E1	1	Thorne Av Towrang Av Turner St Twynam Dr	B3 C4 C5 C3 A4 D3
Cartwright PI Cathcart St Cemetery St Chantilly Court Chantry St	C5 A6 E4 A6 D4	Gray Av Greenaway Pl Green Valley Ro Grunsell Cr Gulson St Gundary St	A5	Memorial Rd Middle Arm Rd Mill St Montague St Mount St	D7 D2 D2 C5 B4		• 0 Union L Union St Usahers L	D4 D4 • D4
Chatsbury St Chisholm St Chiswick St Church St Churchill St Citizen St	D4 B6 D5,E5 C5 B7 C4 C6	H Hampden St Hampshire L Harris St Hawkins Pl	D2 C5 F4 D2	Mullen St Mulwaree St Mundy St Murec St Murray St	B4 D5 B6 D3 C4		V Verner St Victoria Ave Victoria Pde Victoria St View St	C5 C5 C4 B5
City View Rd Clifford St Clinton L Clinton St Clyde St College St College St Combermere St Common St	85 C6 A5,85 A4 B5 D4 A6,86	Hawthorne St Healey St Henderson St Henry St Hercules St Hetherington St High St Hill St	B4 E1 A5 D5 D6 E5 E6 B7	N New St New St Newton St Nichols St Nicholson St North St	C4 D4 B4 D2 B4 C5		W Walker St Wayo St Werriwa St Wheatley Av William St Wilmot St Wollondilly Av	C6 E4 D4 C3 D4 E1 D2
Confoy PI Constantina Circ Cooma Av Copford Rd Coromandel St	E2 B4 C6 E2 B6	Hillview Rd Hoddle Av Holland St Hollis Av Horne Sq	C5 B4 C5 B7 C5	O Oakwood Ave O'Brien St Opal St Ottiwell St	C3 B5 C4 C6 B7		Woodward St Wran St Wyatt St	C1 B5
Cove St Cowper Av	D4 B5	Hoskins St Hovell St	B4 B7	Oxley St	MC.		Yarrowlow St	D2



## INDEX TO GOULBURN STREETS

LOCALITIES Bradfordville Eastgrove Garfield Ifield	D2 D6 B5 C4	Cowper St Craig St Cressy St Crestwood Dr Crundwell St	B6,C5 D6 B6 C3 E4		Howard Byde Hume Hwy Hurrell St Hurst St	C3 B7 D2 C4		Park St Parkside Pl Phillip St Pitt St Prell St Prince St	C4 C3 D5 B4 C5 C4 E1
A Ada St Adam St Addison L Addison St	D6 B6 C8 A5,85	D Dalley St Dandarbong Cr Darcy Cr Davies Cr	E1 D1 B7 B7		Jacqua Av John St Joshua St Jubilee Av	C3 B5 D4 B7		Princess St Princes Av Progress St Pursehouse PI	E1 A6 D1 E2
Albert St Albion St Allison St	C4 C3 D4	Deccan St Denison St Derwent St	85 C5 C4		K Kadwell St Kelso St	B4 B6		Q Queen St	D2
Angela PI Argyle St Arnheim St Atkinson Cr Auburn St	B4 C4 C4 D2 C6	Dewhirst St Dixon St Duck Av Duke St	E1 B4 D5 A5		Kenmore St Kent St Kerr PI King St Kinghorne St	D4 B5 C3 C6 C4		R Record St Reign St Renshaw St Rex St	D2 D2 B3 E1 D4
Audubon Cr Australia St Avoca St	C4 C6 C4	E East St Edward St Eldon St	D5 B6 C6		Kingsway Kirke PI Knox St Komungla Cr	B6 D2 A6 D2		Reynolds St Rhoda St Ridge St River St	A6 A6 A5
B Ball PI Ballarnya Av Ballina St Banksia Way Barber St Barlow PI Bathurst St Bellevue St Belleve St Belleve St	D2 C3 C6 D6 B4 C5 D6 D4 C4	Eleanor St Elizabeth St Ellesmere St Elm St Emma St Emmerson St Endeavour Ave Erith St Evans St	D6 B6 C5 B4 D6 B6 C3 C4 B5		L Lamarra PI Lansdowne PI Lansdowne St Lagoon St Lapis St Lawrenny Av Leeson St Lillac Pi	B4 B7 B7 D4 D7 C4 D6 C5		Robert St Robinson St Rose St Ross PI Ross St Rossiville Rd Ruby St Russell St Ryan PI	D5 A7 B6 C5 E2 A5 C4 C5 E1
Ben St Benbullen PI Benlin Ct Bennett St Beppo St Betts St Bishop St Bisckshaw Rd Bolong PI Boomerang Dr	C2 D2 E1 B7 C4 B5 D4 C6 C3 A6	F Faithful St Farm Rd Fenwick Cr Finlay Rd Fitzroy St Forbes St Forster St Francis St Furner St	86 D6 C5 B7 B3 D6 B4 B6 B6		Lisgar St Lithgow St Little Addison St Little Bourke St Liewellyn Av Loder St Long St Lorne St	B7 C4 C6 C5 B5 A6 E5 C4		Salford St Sanita St Sanita St Sellors St Shepherd St Shepherds Ct Short St Show St Sinclair St	85 86 C4 C4 C5 D2 84 E4 C5.C7
Bourke St Boxers Creek Rd Bradford Dr Bradley St Braidwood Rd Brendas Dr Brewer St	06 E7 D2 O5 C7 B4 E3	G Gallaher PI Gannon St Garfield Av Garroorigang Rd George St	E1 C5 B6 B7 C4	201	MacAlister Dr Macquarie St Major Dr Malvern Rd Manar St Manfred Pl Manion St	84 84 85 D1 C3 86 D4		Sloane St Slocombe St Stalker St Sterne St Stewart St Strathaird L Strathailan Cr	A6 B5 D4 A6 D4 D2
Broughton St Brownhill St Bruce St Bryant St Buffalo Cr Bungonia Rd Burge St Bufler Pl	C7 D4 D4 B5 C4 D7 A6 D2	Gleben St Gildrings St Gildrings St Glebe Av Glebe St Glendare Cr Glenelig St	C4 C3 A5 C6 C6 C6 D2 D6		Market St Marsden St Martyr St Mary St Marys Mount Rd Maud St May St Mayor St	C5 D4 B6 A6,86 B2 E3 D6 B5		T Tara PI Taralga Rd Tarlo St Taylor St Teece PI The Avenue Therry Av	C4 E2 D3 C4 D2 B3 C4
C Caoura Cr Caoura Pl Carr St	C3 C3 A7	Godfrey St Goldsmith St Gorman Rd Gourock Av Grafton St	B4 C4 F3 C2 D5	3	Mazamet Rd McDermott Dr McKell Pl Meehan St Meyer St	A7 C3 C5 C4		Thorne Av Towrang Av Turner St Twynam Dr	C5 C3 A4 D3
Carramar Way Cartwright Pl Cathcart St Cemetery St Chantilly Court	A6 C5 A6 E4 A6	Grant Pde Gray Av Greenaway Pl Green Valley Rd Grunsell Cr	D2 B6 A5 C3 D2		Memorial Rd Middle Arm Rd Mill St Montague St Mount St	D7 D2 D2 C5 B4		U Union L Union St Usshers L	D4 D4 D4
Chantry St Chatsbury St Chisholm St Chiswick St Church St Churchill St	D4 D4 B6 D5,E5 C5 B7	Gulson St Gundary St H Hampden St Hampshire L	C3 D2 C5		Mullen St Mulwaree St Mundy St Murac St Murray, St	B4 D5 B6 D3 C4		V Verner St Victoria Ave Victoria Pde Victoria St View St	C5 C5 C5 C4 B5
Citizen St City View Rd Clifford St Clinton L Clinton St Clyde St College St	C4 C6 B5 C6 A5,B5 A4 B5	Harris St Hawkins PI Hawthorne St Healey St Henderson St Henry St Hercules St	F4 D2 B4 E1 A5 D5 D6		N Neville St New St Newton St Nichols St Nicholson St North St	C4 D4 B4 D2 B4 C5	200	W Walker St Wayo St Werriwa St Wheatley Av William St	C6 E4 D4
College St Colle St Combermere St Common St Confoy PI Constantina Circu Cooma Av	D4 A6,86 F5 E2 uit B4 O6	Hetherington St High St Hill St Hillview Rd Hoddle Av Holland St	E6 B7 C5 B4 C5		O Oakwood Ave O'Brien St Opal St Ottiwell St	C3 B5 C4 C6		Wilmot St Wollondilly Av Woodward St Wran St Wyatt St	C3 D4 E1 D2 C1 B5
Copford Rd Coromandel St Cove St Cowper Av	E2 86 D4 85	Hollis Av Horne Sq Hoskins St Hovell St	B7 C5 B4 B7		Oxley St P Park Rd	B7 D6		Y Yarrowlow St	D2

